**EXAMPLE NCER 2018** 

National Conference on Ecosystem Restoration

Building connections from the local to the landscape scale





### KEEPING UP WITH THE TIDE -RESTORATION DESIGN CONSIDERATIONS IN THE SOFT SOILS OF COASTAL LOUISIANA

National Conference on Ecosystem Restoration 2018



# Overview

- The Issue
- Project Challenges
- Example Projects / Lessons Learned



Entrance of Joseph Harbor at Rockefeller Wildlife Refuge in Cameron Parish

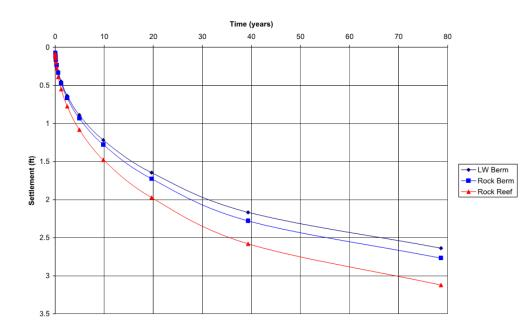
# The Issue

- Loss of Land... wetlands, habitat, recreation
- Soft soils = no foundation
- Engineer feasible solutions within the environmental and site constraints



# **Project Challenges**

- Foundation and Settlement Design
- Project Life (projects continue to sink...)
- Continually Changing Site Conditions
- Project Accessibility Shallow Water Access



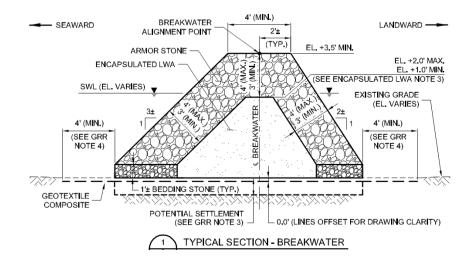
# Biloxi Marsh Shoreline Protection (PO-72)

- Exposure to large waves across Lake Borgne
- Extremely soft organic soils
- 10 ft of yearly shoreline loss with areas up to 50 ft per year
- 4 miles of shoreline protection



# Biloxi Marsh Shoreline Protection (PO-72)

- Highly organic soft soils and high wave energy – limited options for shoreline protection
- Challenged with maintaining elevation without adding weight
- Lightweight aggregate core breakwater





# Biloxi Marsh Shoreline Protection (PO-72)

- High rates of erosion
- Design surveys outdated
  - Design survey in 2009
  - $_{\circ}~$  Construction in 2013
- Design layout updated with construction surveys



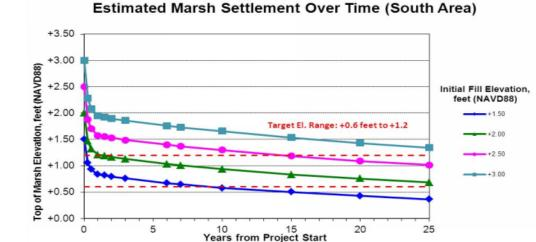
### Rockefeller Refuge Marsh Restoration

- State Refuge mitigation bank
- Restore 170+ acres of marsh at 3 sites
- Soft clay soils
- Material dredged from historic oil field canals



# Rockefeller Refuge Marsh Restoration

- Mitigation bank success criteria
  Short and Long Term criteria
- Elevation continues to drop over time
- Considerations for subsidence and sea level rise



### Rockefeller Refuge Marsh Restoration

- Post construction monitoring
- Required for mitigation bank
- Provides valuable data on actual conditions




- 3 miles shoreline protection
- Exposed shoreline across Lake Pontchartrain
- Soft organic soils
- Relic cypress stumps and roots





- Design for settlement and stability based on soil boring data
- Relic root structure beneath the breakwater



- Relic stumps and shallow water
- Difficulties for access during construction
- Access channels
- Contractor's option to reuse/sell woody material



- Breakwater layout based on soft soil conditions and relic stumps
- Breakwater layout
  - $_{\circ}~$  Depth considerations
  - Avoided stumps (mostly...)





### Thank You! Questions?

Brett Geesey, P.E. HDR Engineering, Inc. Brett.Geesey@hdrinc.com 337-347-5598



